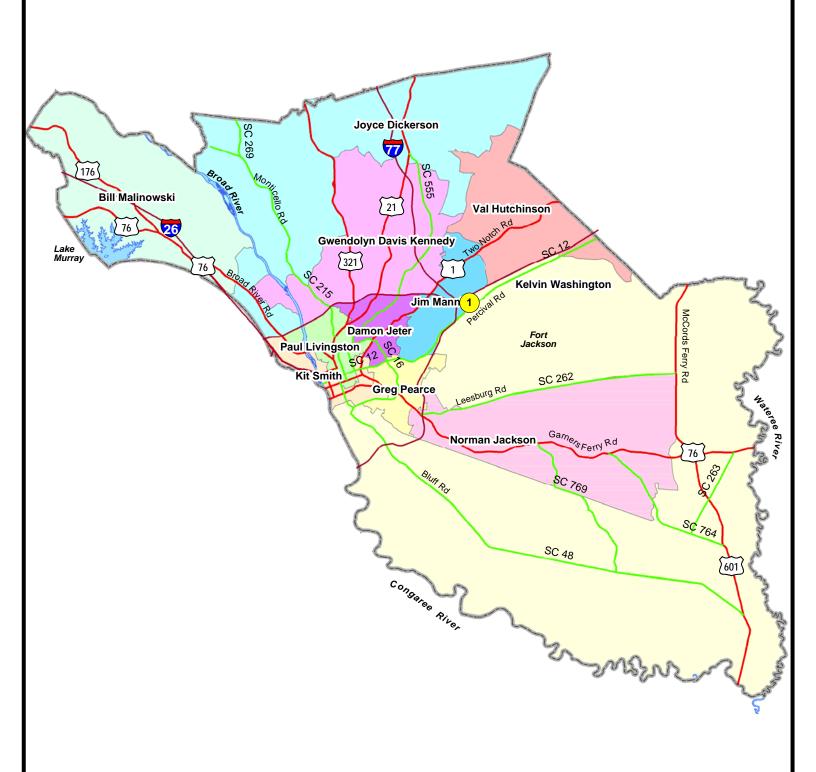
RICHLAND COUNTY PLANNING COMMISSION



DECEMBER 7, 2009

RICHLAND COUNTY PLANNING COMMISSION DECEMBER 7, 2009



CASE NO.	APPLICANT	TMS NO.	LOCATION	DISTRICT
1. 09-19 MA	Hock Development Co.	19813-06-25	Alpine Rd. & Old Percival Rd.	Washington

RICHLAND COUNTY PLANNING COMMISSION

Monday, December 7, 2009 Agenda 1:00 PM 2020 Hampton Street 2nd Floor, Council Chambers

PUBLIC NOTICE ANNOUNCEMENT

PRESENTATION OF MINUTES FOR APPROVAL

a. November minutes

ROAD NAME APPROVALS

AGENDA AMENDMENTS

MAP AMENDMENTS

Case #09-19 MA
 Hock Site
 Hock Development Co.
 GC & RM-HD to GC (1.34)
 TMS # 19813-06-25
 Alpine Rd. & Old Percival
 Page

TEXT AMENDMENTS

- ORDINANCE TO CREATE A FORM BASED NEIGHBORHOOD DISTRICT (FBND). Page 1
- 2. AS TO ALLOW AN EXEMPTION FOR LUMINAIRES ON OUTDOOR ATHLETIC/SPORTS FIELDS FROM THE REQUIREMENT OF BEING "FULL-CUTOFF CERTIFIED". Page 11
- 3. ORDINANCE TO AMEND ROAD NAMES AND ADDRESSING REQUIREMENTS Page 13
- **4.** ORDINANCE TO ALLOW SUBDIVISION OF LAND OFF OF A CROSS-ACCESS EASEMENT Page 18

OTHER BUSINESS

1. 2010 Calendar

ADJOURNMENT



Richland County Planning & Development Services Department

Map Amendment Staff Report

PC MEETING DATE: December 7, 2009

RC PROJECT: 09-19 MA APPLICANT: Bill Hock

PROPERTY OWNER: Hock Development Company

LOCATION: Intersection of Alpine Road & Old Percival

TAX MAP NUMBER: 19813-06-25

ACREAGE: GC (1.19), RM-HD (.15), Total (1.34)

EXISTING ZONING: GC and RM-HD

PROPOSED ZONING: GC

PC SIGN POSTING: November 12, 2009

Staff Recommendation

Approval

Background /Zoning History

The current zoning, General Commercial District (GC) and Residential Multi-family High Density District (RM-HD) reflects the original zoning as adopted September 7, 1977. The parcel contains approximately 230.44 feet of frontage along Alpine Road and 272.53 feet of frontage on Old Percival Road.

Summary

The General Commercial District (GC) is intended to accommodate a variety of commercial and nonresidential uses characterized primarily by retail, office, and service establishments and oriented primarily toward major traffic arteries or areas of predominantly commercial usage and characteristics.

No minimum lot area, except as required by DHEC. The maximum allowed density for residential uses is sixteen (16) dwelling units per acre.

Existing Zoning		
North:	RM-HD	Single Family Residences
South:	GC	Undeveloped
East:	GC	Undeveloped
West:	GC	Residence

1

Plans & Policies

The <u>Imagine Richland 2020 Comprehensive Plan "Northeast Area Land Use Map"</u> designates this area as Commercial in the Established Urban District.

Objective: "Foster new development in areas with adequate infrastructure."

<u>Compliance</u>: The subject parcel has existing water and sewer connections with existing road frontage.

Principle: "Sites that don't encroach or penetrate established residential areas".

Non-Compliance: The site will be adjacent to existing single family homes.

Traffic Impact

The 2008 SCDOT traffic count at Station # 498, is northwest of the site on Alpine Road, was 12,200 Average Daily Traffic (ADT's). Alpine Road is classified as a two lane undivided collector road with a design capacity of 8,600 ADT's. Alpine Road is currently functioning over the designed roadway capacity and operating at a Level of Service (LOS) "F". A more in depth traffic analysis will take place when site plans are submitted.

Compliance with Pending Comprehensive Plan - Land Use Element 2009

The pending Land Use Element designates this area as Suburban, **Suburban Land Use** Throughout the suburban areas infill development should be a focus in residential, commercial and industrial areas, complementing and connecting the existing sprawl pattern. Existing housing should be maintained and rehabilitated with traffic calmed on residential streets. Public facilities such as schools, libraries, and recreation centers should be located reinforcing community centers

Commercial/office activities should be located at traffic junctions or areas where existing commercial and office uses are located. These uses should not encroach on established residential areas.

The subject parcel currently contains a majority General Commercial District (GC) zoning and is located at the intersection of Alpine Road and Old Percival Road. The subject parcel is an example of infill development in the suburban area. The Comprehensive Plan recognizes the need to focus on available parcels that have existing infrastructure in place and not sprawling out into areas where infrastructure is non existent.

The proposed Amendment is **in compliance** with the Pending 2009 Comprehensive Plan.

Conclusion

The proposed zoning would compliment the existing General Commercial Districts (GC) to the south, west, and east of the subject parcel. Each of the four corner parcels at the intersection of Alpine Road and Old Percival Road are zoned General Commercial District (GC). There is a number of existing undeveloped General Commercial (GC) zoned parcels to the northwest and south of the parcel along Alpine Road.

The parcel currently has a split zoning; and originally part of a 3.21 acre tract before being subdivided and approved by the planning department on 6/21/02 (SD-02-202). The size of the

Residential Multi-Family High Density District (RM-HD) portion of the parcel is 0.15 acres and would be difficult to develop under the current split zoning due to size and configuration. Under Chapter 26 Section 26-52, subsection (b), paragraph (2), subparagraph (b) of the Land Development Code, a change in zoning for a parcel less than two acres may be requested if it is:

An extension of the same existing zoning district boundary.

The subject parcel is currently undeveloped. The Residential Multi-Family High Density District (RM-HD) does not allow the majority of uses that are permitted outright under the General Commercial District (GC). The Residential Multi-Family High Density District (RM-HD) has different requirements for buffer yards, uses, setbacks, and parking. Water and sewer service is available on site. Water is provided by the City of Columbia and sewer is provided by East Richland County Public Service District.

The subject parcel is located within the proposed 3,000 foot Military Buffer Zone around Fort Jackson. Under Chapter 29 of the South Carolina Local Government Comprehensive Planning Enabling Act, Article 13 SECTION 6-29 1630. The commander of the federal military installation will be notified of any of the following:

proposed land use or zoning decision involving land that is located within a federal military installation overlay zone, or if there is no such overlay zone, within three thousand feet of any federal military installation........Upon receipt of the written recommendation specified in subsection (A) (1) make the written recommendations a part of the public record........ If the base commander does not submit a recommendation pursuant to subsection (A)(1) by the date of the public hearing, there is a presumption that the land use plan or zoning proposal does not have any adverse effect relative to the matters specified in subsection (C).

Information has been mailed to Brigadier General Bradley W. May, the commanding officer of Fort Jackson. In accordance with Chapter 29 of the South Carolina Local Government Comprehensive Planning Enabling Act, Article 13 SECTION 6-29-1630 the presumption is that the proposed rezoning will not have an adverse affect on Fort Jackson.

The proposed General Commercial (GC) zoning will not create a negative impact on Fort Jackson, and would not permit uses that produce smoke, dust, nor allow high rise buildings without meeting the special requirements outlined in the Land Development Code. While in some instances off base electronic broadcasting equipment can affect equipment on base the proximity of the residential parcels north of the subject site will prevent its placement. Radio, television, and telecommunication towers are allowed under special exceptions in Sec. 26-152 (22). The special exceptions section states that transmitting towers:

Shall no be located within fifty (50) feet of a residential zoning district or an inhabited residential dwelling. Or for towers in excess of fifty (50) feet, the setback shall increase one (1) foot for each foot of height of the tower as measured from the base of the tower. The maximum required separation being two hundred fifty (250) feet. (D) The proposed user must show proof of an attempt to collocate on existing communication towers, and must be willing to allow other users to collocate on the proposed tower in the future subject to engineering capabilities of the structure. (E) Towers shall be illuminated as required by the Federal Communications Commission, Federal Aviation Administration, or other regulatory agencies.

The proposed rezoning request **is compatible** with the surrounding land uses. Planning Staff recommends **Approval** of this map amendment.

Zoning Public Hearing Date

January 26, 2010



DEPARTMENT OF PLANNING & DEVELOPMENT SERVICES

Post Office Box 192 • 2020 Hampton Street • Columbia, S.C. 29202 Zoning & Land Development: (803) 576-2180 • Zoning Fax: (803) 576-2182

November 6, 2009

Fort Jackson Commanding General Attn: Brigadier General Bradley W. May 4325 Jackson Boulevard Fort Jackson, South Carolina 29207

RE: Rezoning within the Military Buffer

Location: Intersection of Alpine Rd and Old Percival Rd.

TMS#: 19813-06-25

Dear Brigadier General May,

The application "<u>Hock Site 09-19MA</u>" dated 10/8/09 was submitted for a rezoning request. This site is within 3,000 feet of your military installation; by notifying you, we ensure consistent notification and cooperation between county government and the U.S. Army for rezoning activities in Richland County.

We request the commander of the federal military installation submit a written recommendation as part of the public record, complying with Chapter 29 of the South Carolina Local Government Comprehensive Planning Enabling Act, Article 13 SECTION 6-29 1630. If no written recommendation is received, Richland County staff will presume the proposed re-zoning does not adversely affect the military installation.

The Planning Commission meeting addressing this map amendment will be held on **December 7** at 1:00pm. Additionally, County Council will hear this matter at the Zoning Public Hearing, scheduled for **December 22** at 7:00pm. Both meetings will be held in Council Chambers located on the 2nd floor of the Richland County Administration Building located at 2020 Hampton Street.

Attached for your records are the initial staff recommendation and an aerial photo with the surrounding zoning. If you have any further questions or concerns please contact me at 576-2172 or delaget@rcgov.us.

Sincerely,

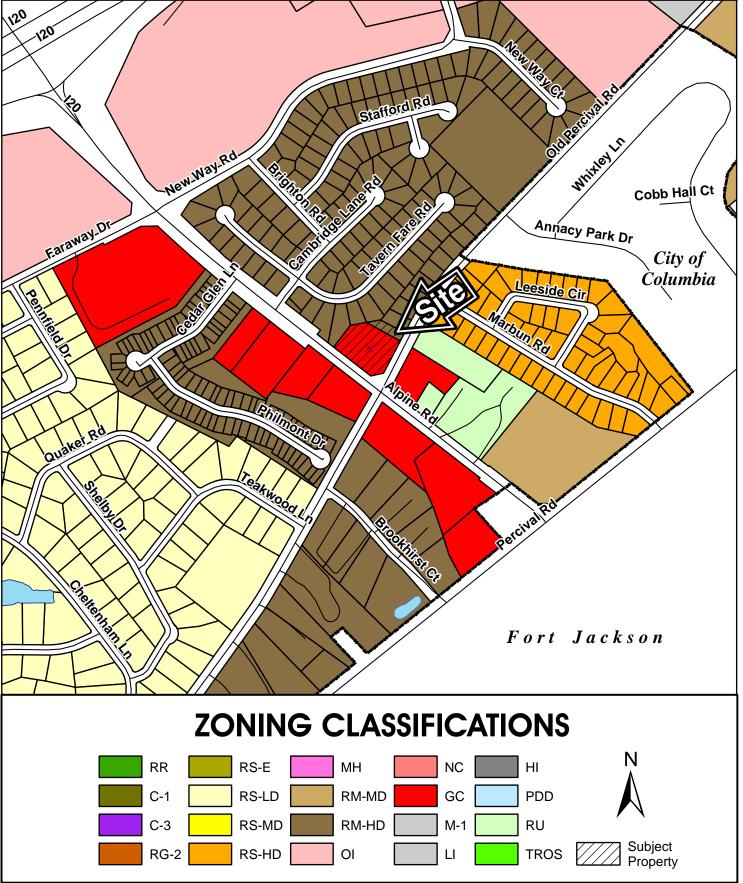
Thomas DeLage

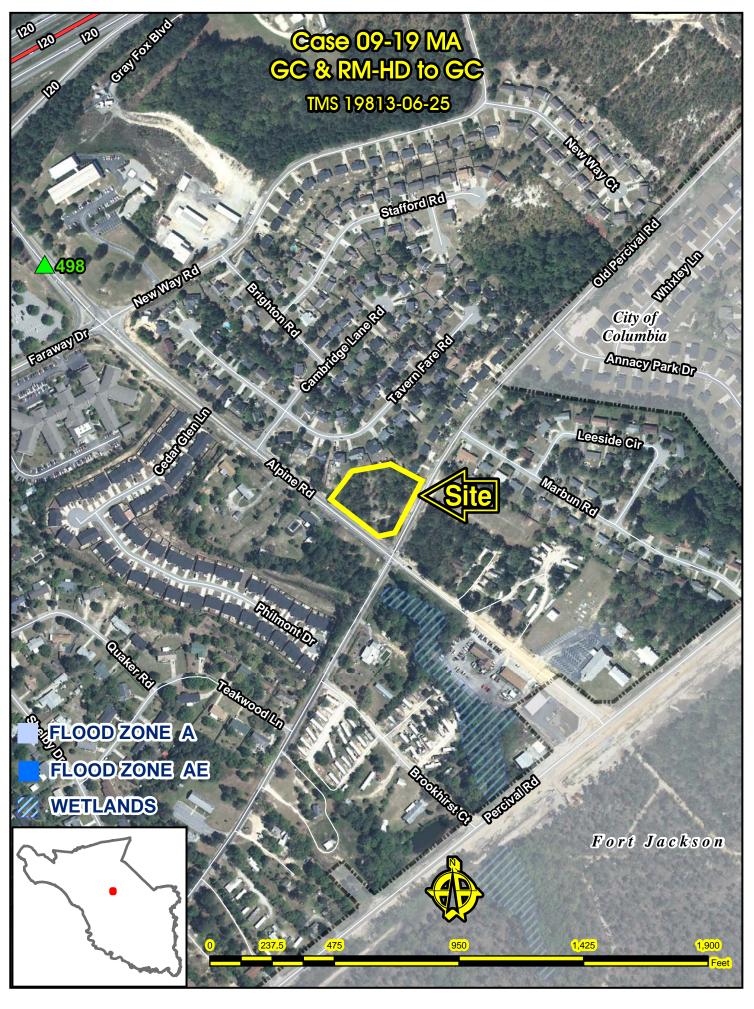
Comprehensive Planner

Thems E Dedug V-

Cc: Joseph Kocy, Planning Director









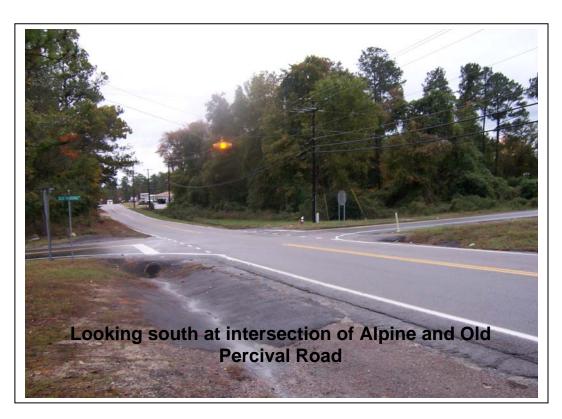
CASE 09-19 MA From GC/RM-HD to GC

TMS# 19813-06-25

Intersection of Alpine Road & Old Percival









EXPLANATION OF ORDINANCE CREATING A FORMED-BASED NEIGHBORHOOD DISTRICT.

Title:

AN ORDINANCE AMENDING THE RICHLAND COUNTY CODE OF ORDINANCES; CHAPTER 26, LAND DEVELOPMENT; SO AS TO ESTABLISH A FORMED-BASED NEIGHBORHOOD DISTRICT.

Background:

This ordinance is being initiated by the Neighborhood Improvement Program (Planning Director, Joseph Kocy) and is supported by planning staff as an appropriate amendment to the Land Development Code as a means for implementing the Crane Creek and Trenholm Acres/Newcastle Master Plans, and will also be applied to future master planning areas.

What this ordinance will do:

The ordinance will create six (6) new zoning classifications to include Green Residential 1 (GR-1), Neighborhood Mixed-Use 1 (NMU-1), Activity Center Mixed-Use 1 (ACMU-1), Activity Center Mixed-Use 2 (ACMU-2), Activity Center Mixed-Use 3 (ACMU-3), and Industrial (I-1). These zoning classifications can be applied to properties inside master planning areas that have been designated by Richland County Council.

Requests for a change in zoning classification within a Form-based Neighborhood District shall be limited to one of the Form-based district classifications, i.e., GR-1, NMU-1, ACMU-1, ACMU-2, ACMU-3, or I-1.

(See Disk Included in Package)

EXPLANATION

Title:

AN ORDINANCE AMENDING THE RICHLAND COUNTY CODE OF ORDINANCES; CHAPTER 26, LAND DEVELOPMENT; ARTICLE VII, GENERAL DEVELOPMENT, SITE AND PERFORMANCE STANDARDS; SECTION 26-177, LIGHTING STANDARDS; SUBSECTION (B); PARAGRAPH (1); SO AS TO ALLOW AN EXEMPTION FOR LUMINAIRES ON OUTDOOR ATHLETIC/SPORTS FIELDS FROM THE REQUIREMENT OF BEING "FULL-CUTOFF CERTIFIED".

What this ordinance will do:

It came to the Planning Department's attention that the County's requirement of "full cut-off" luminaires is a term used on parking lots and building lighting, but that sports lighting is "shielded to minimize glare" and is not full cut-off. This ordinance will amend Section 26-177 to correct this error in terminology.

STATE OF SOUTH CAROLINA COUNTY COUNCIL FOR RICHLAND COUNTY ORDINANCE NO. ____-10HR

AN ORDINANCE AMENDING THE RICHLAND COUNTY CODE OF ORDINANCES; CHAPTER 26, LAND DEVELOPMENT; ARTICLE VII, GENERAL DEVELOPMENT, SITE AND PERFORMANCE STANDARDS; SECTION 26-177, LIGHTING STANDARDS; SUBSECTION (B); PARAGRAPH (1); SO AS TO ALLOW AN EXEMPTION FOR LUMINAIRES ON OUTDOOR ATHLETIC/SPORTS FIELDS FROM THE REQUIREMENT OF BEING "FULL-CUTOFF CERTIFIED".

Pursuant to the authority granted by the Constitution and the General Assembly of the State of South Carolina, BE IT ENACTED BY THE RICHLAND COUNTY COUNCIL:

SECTION I. The Richland County Code of Ordinances, Chapter 26, Land Development; Article VII, General Development, Site and Performance Standards; Section 26-177, Lighting Standards; Subsection (b), Standards; Paragraph (1), Requirements for all zoning categories and applications; Subparagraph (b); is hereby amended to read as follows:

All luminaires shall be full-cutoff certified; provided, however, outdoor (b) athletic/sports fields are exempt from this requirement as long as the luminaires are shielded to minimize glare.

SECTION II. Severability. If any section, subsection, or clause of this ordinance shall be deemed to be unconstitutional or otherwise invalid, the validity of the remaining sections, subsections, and clauses shall not be affected thereby.

SECTION III. Conflicting Ordinances Repealed. All ordinances or parts of ordinances in conflict with the provisions of this ordinance are hereby repealed.

SECTION IV. Effective Date. This ordinance shall be enforced from and after , 2010. RICHLAND COUNTY COUNCIL BY:______, Chair ATTEST THIS THE DAY OF , 2010. Michielle R. Cannon-Finch Clerk of Council Public Hearing: First Reading: Second Reading: Third Reading:

EXPLANATION

Title:

AN ORDINANCE AMENDING THE RICHLAND COUNTY CODE OF ORDINANCES; CHAPTER 26, LAND DEVELOPMENT; SECTION 26-183, ROAD NAMING AND ADDRESSING; SO AS TO ADOPT A "UNIFORM ROAD NAMING AND ADDRESSING MANUAL FOR RICHLAND COUNTY, SOUTH CAROLINA".

What this ordinance will do:

One new definition will be added:

Uniform Road Naming and Addressing Manual for Richland County, South Carolina. The manual establishing a uniform system for road naming and addressing property and buildings on all roads, streets, and public and private ways in the unincorporated area of Richland County, which was approved by County Council.

In addition, this ordinance will delete all of the existing language found in "Sec. 26-183. Road naming and addressing", and amend it to read simply as:

All road names and addressing requirements shall conform to the standards set forth in the county's "Uniform Road Naming and Addressing Manual for Richland County, South Carolina", which is hereby adopted and incorporated by reference.

The actual "Uniform Road Naming and Addressing Manual" is also before you for your review.

STATE OF SOUTH CAROLINA COUNTY COUNCIL FOR RICHLAND COUNTY ORDINANCE NO. ____09HR

AN ORDINANCE AMENDING THE RICHLAND COUNTY CODE OF ORDINANCES; CHAPTER 26, LAND DEVELOPMENT; SECTION 26-183, ROAD NAMING AND ADDRESSING; SO AS TO ADOPT A "UNIFORM ROAD NAMING AND ADDRESSING MANUAL FOR RICHLAND COUNTY, SOUTH CAROLINA".

NOW, THEREFORE, pursuant to the authority granted by the Constitution and the General Assembly of the State of South Carolina, BE IT ENACTED BY THE RICHLAND COUNTY COUNCIL:

<u>SECTION I.</u> The Richland County Code of Ordinances, Chapter 26, Land Development; Article II, Rules of Construction/Definitions; Section 26-22, Definitions; is hereby amended to include in the appropriate alphabetical order, the following definition:

<u>Uniform Road Naming and Addressing Manual for Richland County, South Carolina.</u> The manual establishing a uniform system for road naming and addressing property and buildings on all roads, streets, and public and private ways in the unincorporated area of Richland County, which was approved by County Council.

<u>SECTION II.</u> The Richland County Code of Ordinances, Chapter 26, Land Development; Article VII, General Development, Site, and Performance Standards; Section 26-183, Road Naming and Addressing; is hereby amended to read as follows:

Sec. 26-183. Road naming and addressing. All road names and addressing requirements shall conform to the standards set forth in the county's "Uniform Road Naming and Addressing Manual for Richland County, South Carolina", which is hereby adopted and incorporated by reference.

<u>SECTION III.</u> <u>Severability</u>. If any section, subsection, or clause of this Ordinance shall be held by a court of competent jurisdiction to be unconstitutional or otherwise invalid, such finding shall not affect the validity of the remaining sections, subsections, and clauses of this Ordinance.

<u>SECTION IV.</u> <u>Conflicting Ordinances Repealed.</u> All ordinances or parts of ordinances in conflict with the provisions of this Ordinance are hereby repealed.

<u>SECTION V.</u> <u>Effective Date</u>. This Ordinance shall be effective from and after ______, 2010.

RICHLAND	COUNTY	COUNCIL	
BY:			
			Choi

Attest this day of
, 2010
Michielle R. Cannon-Finch Clerk of Council
RICHLAND COUNTY ATTORNEY'S OFFICE
Approved As To LEGAL Form Only No Opinion Rendered As To Content
Public Hearing: First Reading: Second Reading: Third Reading:

EXPLANATION

Title:

AN ORDINANCE AMENDING THE RICHLAND COUNTY CODE OF ORDINANCES; CHAPTER 26, LAND DEVELOPMENT; SO AS TO PROVIDE ACCESS TO SITES THROUGH THE USE OF A CROSS-ACCESS EASEMENT DURING THE SUBDIVISION PROCESS UNDER CERTAIN CONDITIONS.

What this ordinance will do:

Two new definitions will be added:

Condominium. Individual ownership of a unit, and the common right to share with other co-owners in the general and limited common elements of the property.

Cross-access easement. An easement wherein a grantor conveys to a grantee, his/her/its heirs, successors in interest, and/or assigns, a perpetual nonexclusive easement that may include such matters as: vehicular and pedestrian access, ingress, egress; the location and amount of parking of vehicles; and/or landscaped areas; and/or any shared maintenance responsibilities.

In addition, this ordinance will amend Section 26-222, General Requirements; Subsection (d), Access Requirement for Subdivision; to allow land to be subdivided through the use of a recorded cross-access easement, at least twenty-seven (27) feet in width, for commercial or condominium sites (rather than the former requirement of having direct access from a public or private road, with a minimum 50-foot right-of-way).

STATE OF SOUTH CAROLINA COUNTY COUNCIL FOR RICHLAND COUNTY ORDINANCE NO. ____-10HR

AN ORDINANCE AMENDING THE RICHLAND COUNTY CODE OF ORDINANCES; CHAPTER 26, LAND DEVELOPMENT; SO AS TO PROVIDE ACCESS TO SITES THROUGH THE USE OF A CROSS-ACCESS EASEMENT DURING THE SUBDIVISION PROCESS UNDER CERTAIN CONDITIONS.

Pursuant to the authority granted by the Constitution and the General Assembly of the State of South Carolina, BE IT ENACTED BY THE RICHLAND COUNTY COUNCIL:

<u>SECTION I.</u> The Richland County Code of Ordinances, Chapter 26, Land Development; Article II, Rules of Construction/Definitions; Section 26-22, Definitions; is hereby amended to include in the appropriate alphabetical order, the following definitions:

<u>Condominium</u>. Individual ownership of a unit, and the common right to share with other coowners in the general and limited common elements of the property.

<u>Cross-access easement</u>. An easement wherein a grantor conveys to a grantee, his/her/its heirs, successors in interest, and/or assigns, a perpetual nonexclusive easement that may include such matters as: vehicular and pedestrian access, ingress, egress; the location and amount of parking of vehicles; and/or landscaped areas; and/or any shared maintenance responsibilities.

<u>SECTION II.</u> The Richland County Code of Ordinances, Chapter 26, Land Development; Article II, Rules of Construction/Definitions; Section 26-22, Definitions; the term "Subdivision"; is hereby amended to read as follows:

Subdivision. All divisions of a tract or parcel of land into two (2) or more lots, building sites, or other divisions for the purpose, whether immediate or future, of sale, lease or building development. The definition of subdivision does not include condominiums, but does includes:

- (a) All division of land involving a new road or change in existing roads.
- (b) Re-subdivision involving a further division or relocation of lot lines of any lot or lots within a subdivision previously made and approved or recorded according to law.
- (c) The alteration of any roads or the establishment of any new roads within any subdivision previously made and approved or recorded according to law.
- (d) Combinations of recorded lots.

The following exceptions are included within this definition only for the purpose of requiring that Richland County have a record of these subdivisions:

- (a) The combination or recombination of portions of previously platted lots where the total number of lots is not increased and the resultant lots are equal to the standards of this chapter.
- (b) The division of land into parcels of five (5) acres or more where no new road is involved and plats of these exceptions must be received as information by the Richland County Planning and Development Services Department.
- (c) The combination or recombination of entire lots of record where no new road or change in existing roads is involved.

<u>SECTION III.</u> The Richland County Code of Ordinances, Chapter 26, Land Development; Article X, Subdivision Regulations; Section 26-222, General Requirements; Subsection (d), Access Requirement for Subdivision; is hereby amended to read as follows:

(d) Access requirements:

- (1) Access requirements for <u>residential</u> subdivisions. All subdivisions, and/or subdivision lots, shall have direct access to a public or private road, with a minimum fifty (50) foot right-of-way and a minimum twenty (20) foot wide passable surface approved by the county engineer's office. Except for minor subdivisions, all subdivision lots shall have access only to interior subdivision roads.
- (2) Access requirements for commercial subdivisions. All commercial subdivisions, and/or subdivision lots, shall have direct access to a public or private road, with a minimum fifty (50) foot right-of-way and a minimum twenty (20) foot wide passable surface approved by the county engineer's office, or a recorded cross-access easement, at least twenty-seven (27) feet in width, from the public or private road to the commercial site. Except for minor subdivisions, all subdivision lots shall have access only to interior subdivision roads.
- direct access to a public or private road, with a minimum fifty (50) foot right-of-way and a minimum twenty (20) foot wide passable surface approved by the county engineer's office, or a recorded cross-access easement, at least twenty-seven (27) feet in width, from the public or private road to the condominium site.

<u>SECTION IV.</u> <u>Severability</u>. If any section, subsection, or clause of this ordinance shall be deemed to be unconstitutional or otherwise invalid, the validity of the remaining sections, subsections, and clauses shall not be affected thereby.

<u>SECTION V.</u> <u>Conflicting Ordinances Repealed</u>. All ordinances or parts of ordinances in conflict with the provisions of this ordinance are hereby repealed.

<u>SECTION VI.</u> <u>Effective Date</u> . This ord	inance shall be enfo	orced from and after	, 2010.
	RICHLAND (COUNTY COUNCIL	
	BY:		_
		, Chair	
ATTEST THIS THE DAY			
OF, 2010			
Michielle R. Cannon-Finch Clerk of Council	_		
RICHLAND COUNTY ATTORNEY'S C	OFFICE		
Approved As To LEGAL Form Only No Opinion Rendered As To Content	_		
Public Hearing: First Reading: Second Reading: Third Reading:			



2010 Calendar for Planning Meetings

Planning Commission (usually meets 1st Monday of month at 1:00 p.m.)	Board of Zoning Appeals (usually meets 1st Wednesday of month at 1:00 p.m.)	Zoning Public Hearing (usually meets 4 th Tuesday of month at 7:00 p.m.)	Building Codes Board of Adjustment (usually meets 2 nd Thursday of month at 1:30 p.m.)
January 4	January 6	January 26	January 14
February 1	February 3	February 23	February 11
March 1	March 3	March 23	March 11
April 5	April 7	April 27	April 8
May 3	May 5	May 25	May 13
June 7	June 2	June 22	June 10
July 5	July 7	July 27	July 8
August 2	August 4	*	August 12
September 6	September 1	September 28	September 9
October 4	October 6	October 26	October 14
November 4	November 3	November 23	November 11
December 6	December 1	December 28	December 9

All dates and times are subject to change.

For all questions concerning meeting dates and times please contact Suzie Haynes in the Richland County Development Services Division at 576-2176 or suziehaynes@richlandonline.com.

^{*}County Council traditionally does not meet in August.